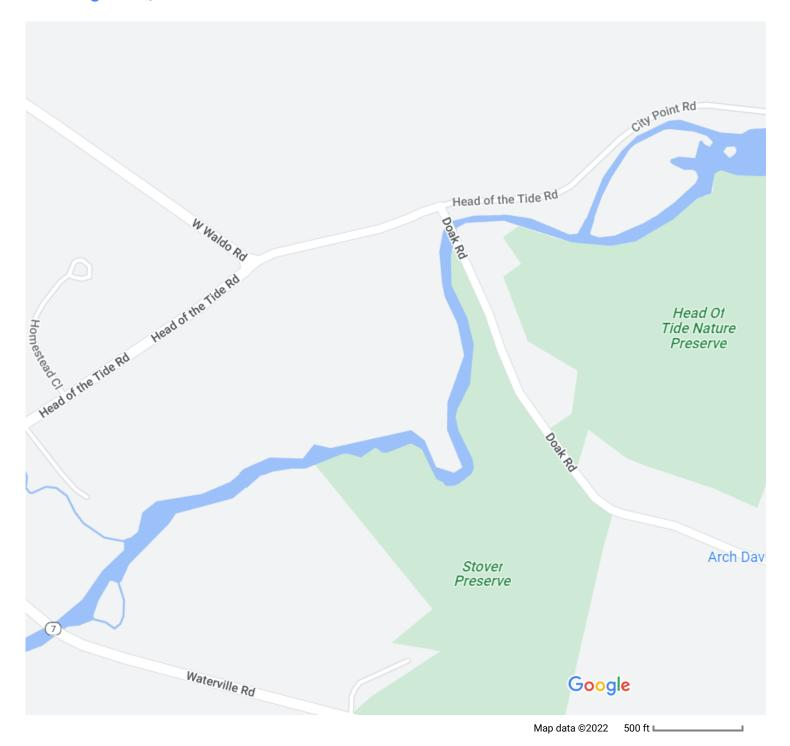
Google Maps Head Of Tide Nature Preserve



https://www.google.com/maps/place/Head+Of+Tide+Nature+Preserve/@44.4471685, -69.0430224, 16z/data=!4m5!3m4!1s0x4cae6d097327b8cd:0xfcf....



Head Of Tide Nature Preserve

4.6 ★ ★ ★ ★ 17 reviews

Nature preserve









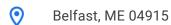


Directions Webs

ite

iveari

Share



Located in: Stover Preserve

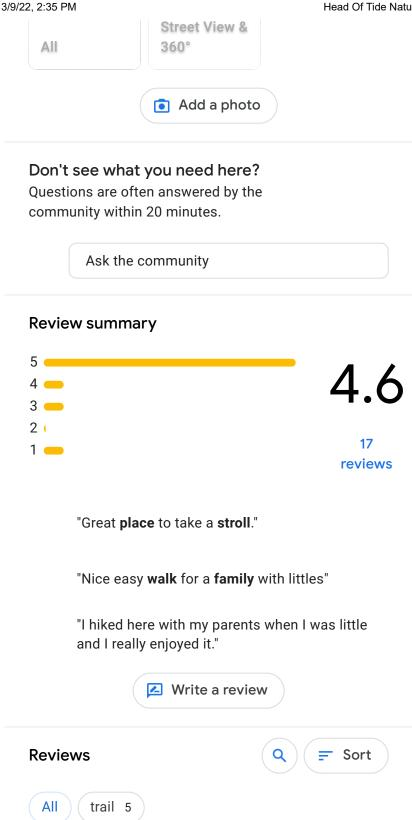
- coastalmountains.org
- (207) 236-0612
- CXX4+43 Belfast, Maine
- Claim this business



Add missing information

Photos









This was a surprisingly beautiful trail system. Lots of trees, leaves, and mushrooms.

+3







Nice trails and a convenient parking lot.





More reviews (14)

People also search for



Belfast Rail Trail 4.7 (133)Hiking area



Little River Trail (27)4.5 Hiking area



Meado 4.0 Nature

Web results



https://www.alltrails.com > trail > head-...

Head of Tide Preserve - Maine | Al...

Head of Tide Preserve is a 1.6 mile moderately trafficked loop trail located near Belfast, Maine that features a river and is rated as ...



https://bangordailynews.com > News

1-minute hike: Head of Tide Prese...

Information: Head of Tide Preserve is a 92-acre property on the Passagassawakeag River in Belfast, at the uppermost reach of the river's tidal ...



https://mainebyfoot.com > stover-and-h...

Stover and Head of Tide Preserve...

Preserve Size: 145 acres (both preserves) · Trail Mileage: 2.7 miles in network · Pets: yes · Difficulty: easy · Sights: permaculture garden, ...

About this data